Chapter 13 The Role of Environmental Factors in Promoting and Limiting Biological Invasions in South Africa



John R. Wilson (D), Llewellyn C. Foxcroft (D), Sjirk Geerts (D), M. Timm Hoffman (D), Sandra MacFadyen (D), John Measey (D), Anthony Mills (D), David M. Richardson (D), Mark P. Robertson (D), and Brian W. van Wilgen (D)

Abstract South Africa is a megadiverse country in terms of biodiversity, with continental South Africa composed of nine terrestrial biomes. This diversity is in part due to the wide range of climatic and topographic conditions that exist in the

J. R. Wilson (\boxtimes)

Centre for Invasion Biology, Department of Botany and Zoology, Stellenbosch University, Stellenbosch, South Africa e-mail: john.wilson2@gmail.com

L. C. Foxcroft Conservation Services, South African National Parks, Skukuza, South Africa

Centre for Invasion Biology, Department of Botany and Zoology, Stellenbosch University, Stellenbosch, South Africa

S. Geerts

Department of Conservation and Marine Sciences, Cape Peninsula University of Technology, Cape Town, South Africa

M. T. Hoffman

Plant Conservation Unit, Department of Biological Sciences, University of Cape Town, Cape Town, South Africa

S. MacFadyen Department of Mathematical Science, Stellenbosch University, Stellenbosch, South Africa

J. Measey · D. M. Richardson · B. W. van Wilgen Centre for Invasion Biology, Department of Botany and Zoology, Stellenbosch University, Stellenbosch, South Africa

A. Mills

Department of Soil Science, Stellenbosch University, Stellenbosch, South Africa

M. P. Robertson Centre for Invasion Biology, Department of Zoology and Entomology, University of Pretoria, Pretoria, South Africa

© The Author(s) 2020 B. W. van Wilgen et al. (eds.), *Biological Invasions in South Africa*, Invading Nature - Springer Series in Invasion Ecology 14, https://doi.org/10.1007/978-3-030-32394-3_13 355

South African National Biodiversity Institute, Kirstenbosch Research Centre, Cape Town, South Africa

country. This chapter explores how these environmental features influence biological invasions (focusing on terrestrial ecosystems). We first discuss broad features of the different landscapes, and then discuss how different environmental factors [geomorphology, soils, climate (including rainfall seasonality), extreme events (specifically droughts and floods), fire, freshwater, and land use] determine which species can establish, spread, and cause adverse impacts. The high diversity of invasive species in South Africa is partly due to the variety of environmental conditions, but some conditions (e.g. fire and aridity) also limit invasions. With reference to plants, invasive species assemblages seem to be co-incident with native species assemblages at a broad-scale (although the driving mechanisms are unclear). However, finer-scale influences of anthropogenic factors (e.g. introduction effort and disturbance) also play important roles in shaping invasive biotas. Together these factors suggest that climate-based species distribution models (with an additional fire filter) can accurately predict the broad-scale potential range of invaders in South Africa. However, at finer scales and for management purposes, we need to understand how humans directly and indirectly influence patterns of invasion.

13.1 What Does South Africa Look Like to an Alien Species?

South Africa is a largely temperate and sub-tropical country covering over 1.2 million km². While most of the country is arid to semi-arid, there are significant gradients in rainfall amounts and seasonality (Fig. 13.1). Elevation varies from sea level to over 3000 m asl. Conditions climatically analogous to those that exist in South Africa occur over approximately a fifth of the world's land surface (Richardson and Thuiller 2007; Fig. 1.1 in van Wilgen et al. 2020a, Chap. 1) [in this chapter we only consider continental South Africa, see Greve et al. (2020), Chap. 8 for a discussion of South Africa's sub-Antarctic islands]. There are nine terrestrial biomes within continental South Africa (Mucina and Rutherford 2006), with each biome largely contiguous to itself. Importantly, the major points of entry of goods coming into the country are in different biomes [Cape Town's ports and airports are in the Fynbos Biome, Durban's in the Indian Ocean Coastal Belt, Port Elizabeth's in the Thicket; the airports in Gauteng (i.e. Johannesburg/Pretoria) are in the Grassland; the land borders of both Beit Bridge and Lebombo are in the Savanna; and the land borders with Namibia are in the Desert] (Fig. 12.1 in Faulkner et al. 2020, Chap. 12) chapter. While human population density is much lower in the more arid biomes (the Desert, Nama-Karoo, and Succulent Karoo Biomes), even in these biomes alien species have been introduced due to farming, as ornamentals and pets, or due to mining activities (e.g. construction, the movement of equipment, and phytoremediation). This means there is a large pool of potential invaders, many opportunities for introduction and dissemination, and a range of environmental factors that can promote or limit invasions.

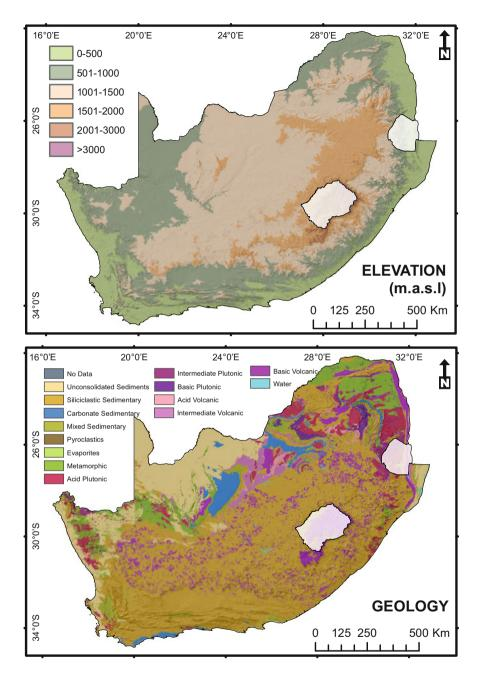


Fig. 13.1 Key environmental conditions of South Africa. ELEVATION: Data obtained from the Shuttle Radar Topography Mission (SRTM; USGS 2014) illustrate how South Africa's terrain varies from zero along the coastline to well over 3000 m above sea level in the Drakensberg mountains. GEOLOGY: Hartmann and Moosdorf (2012) describe 15 dominant rock types in a global lithology and geology (GLiM) assessment. South Africa has 12 of these 15 types, with siliciclastic sedimentary properties dominating (53%) followed by unconsolidated sediments (13%).

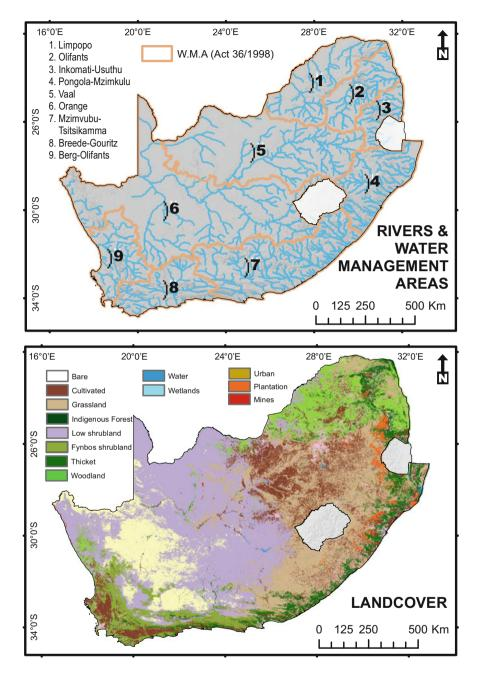


Fig. 13.1 (continued) RIVERS AND WATER MANAGEMENT AREAS (WMA): South Africa has over 1500 km of rivers and streams. To improve integrated water systems management, nine WMA were described in a recent revision of the National Water Act (36/1998) (Department of Water and Sanitation 2016): (1) Limpopo, (2) Olifants, (3) Inkomati-Usuthu, (4) Pongola-Mzimkulu, (5), (6) Orange, (7) Mzimvubu-Tsitsikamma, (8) Breede-Gouritz and (9) Berg-Olifants. LANDCOVER: The 2013–2014 national land-cover dataset was modelled from multi-seasonal Landsat 8 imagery and describes 72 landcover classes summarised down to 14 classes for broad scale visualisation (Department of Environmental Affairs 2015).

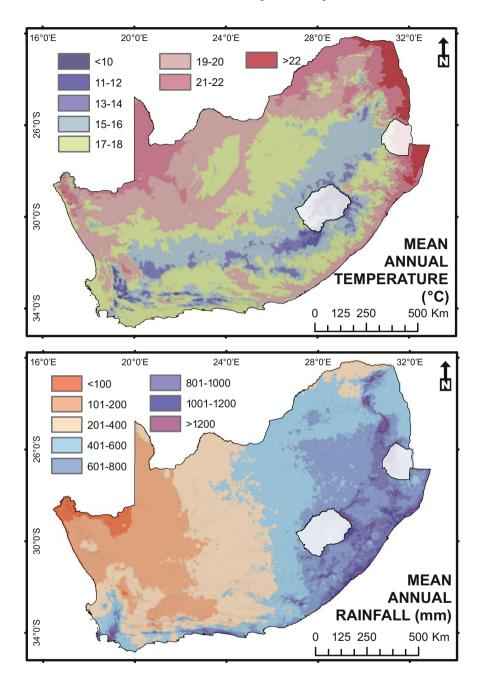


Fig. 13.1 (continued) MEAN ANNUAL TEMPERATURE: South Africa's mean annual temperatures range from <10 °C along the escarpment to over 22 °C in the far north-east. The effects of diurnal, monthly and seasonal patterns of maximum and minimum temperatures are smoothed in this statistic, as described by Schulze and Maharaj (2007a). MEAN ANNUAL RAINFALL: A clear east-to-west rainfall gradient is visible across South Africa with <100 mm falling in the north-west and over 1200 mm in the east (Schulze and Lynch 2007).

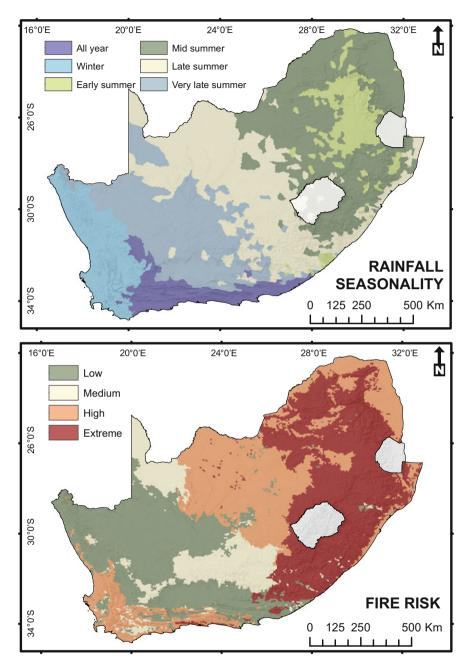


Fig. 13.1 (continued) RAINFALL SEASONALITY: The season in which rainfall predominantly falls is described by Schulze and Maharaj (2007b) as year round, winter, early-summer, mid-summer, late-summer, and very-late-summer. FIRE RISK: In developing a framework for the implementation of a National Veld and Forest Fire Act and providing a protocol for veldfire risk assessment for the National Disaster Management Framework, (Forsyth et al. 2010) quantified the level of risk for different fire scenarios across South Africa. A visual comparison of South Africa's mean annual rainfall and fire risk shows how increased rainfall leads to increased biomass resulting in more frequent fires

Two major river systems, the Limpopo and the Orange, both forming part of South Africa's northern border, contain more than 85% of South Africa's freshwater. Most other catchments are relatively small, and there are no large lakes. South Africa has a 2798 km long coastline, with estuaries making up a small but important component of South Africa's ecosystems [with a total of 465 estuaries, including the largest estuary in Africa, the St Lucia estuary in iSimangaliso Wetland Park in northern KwaZulu-Natal (Allanson and Baird 1999)]. South Africa has a significant marine exclusive economic zone (not including the sub-Antarctic islands) of just over 1 million km², a large proportion of which is on the continental shelf. There are two main oceanic currents, the warm Agulhas current that runs from the north-east to the south-west, and the cold nutrient-rich Benguela current that runs northward along South Africa's west coast. In this chapter we discuss flooding, but the impact of environmental factors on freshwater and marine invasions is discussed elsewhere (Robinson et al. 2020, Chap. 9; Weyl et al. 2020, Chap. 6). Urban ecosystems (and the particular climatic conditions they represent) are also discussed elsewhere (Potgieter et al. 2020, Chap. 11).

The key environmental features of South Africa are summarised in Fig. 13.1. The influence of these conditions on establishment, spread, and the impact of invasives is summarised in Table 13.1, and discussed in more detail using case-studies in the sections that follow.

13.2 Geomorphology

South Africa has a fascinating range of landscapes, and, as a result, a complex array of potential biogeographical barriers. There is substantial variation in elevation—43% of the country is under 1000 m asl; 55% 1000–2000 m asl; and while only 2% is over 2000 m asl, the maximum is 3450 m asl. Elevation in itself is unlikely to have a significant effect on invasions, though due to correlations with remoteness, pathways of introduction, and the impact of road development, the study of elevational patterns of invasions and how these change over time has been (and should continue to be) a valuable topic of applied research in South Africa (e.g. Kalwij et al. 2015). Relief is sharp in many parts of the country, with "topographic roughness" an important correlate of naturalised plant species richness (Richardson et al. 2005).

In comparison to the diversity of landscapes, there is relatively little seismic activity, no volcanoes, and few earthquakes. As in other countries, over-grazing, fires, and injudicious control of bush-thickening vegetation can result in landslides, but relative to other countries, landslides are not a major source of disturbance. The extraction of water through boreholes, the collapse of old mines, and the possibility of fracking, could lead to an increase in the frequency of disturbances (e.g. sinkholes), but it seems unlikely that these will provide major opportunities for invasions.

There are substantial opportunities to investigate the interaction between geomorphology and invasions. Some areas, e.g. mountain tops, are much less invaded, and an evaluation of which elements of the South Africa landscape are currently more invaded and an assessment of the potential for future invasions would be very useful.

13.3 Soils

Soil properties such as pH, texture, redox potential, and nutrient status have myriad effects on the flora and fauna, but our understanding of how they influence invasions is still rudimentary. In general, however, invasibility might be expected to be correlated with the degree of disturbance (e.g. human-mediated physical or chemical disturbance). This is because each soil type has a unique array of chemo-physical properties, and through evolutionary time the native flora and fauna would have developed specific adaptations to deal with these. For example, alien grass species are known to thrive in the Fynbos Biome on old agricultural lands that have in the past been fertilised (Milton 2004). The native fynbos plants did not in general evolve on nutrient-rich soils and this places them at a disadvantage in such environments (Cramer et al. 2014). Similar issues certainly affect the distribution of some alien animal species, such as earthworms (Janion-Scheepers and Griffiths 2020, Chap. 7; Janion-Scheepers et al. 2016).

Given the above principles, the effects of soils on invasions should be analysed on a case-by-case basis. However, it might be possible to generalise for alien trees invading Fynbos and Grassland. In particular the shift from a relatively short plant form (shrubs or grasses) to a tall plant form (trees) can be explained in part by the Catabolic Theory (Milewski and Mills 2010; Mills et al. 2016, 2017). The theory has three main premises: first the availability of catabolic versus anabolic nutrients has marked effects on vegetation structure; second that short plants (e.g. shrubs and grasses) are more competitive than tree seedlings where demand for catabolic nutrients is met by supply; and third that demand for catabolic nutrients is dependent on the rate of photosynthate production (Milewski and Mills 2015; Mills et al. 2013a, b, 2016).

The presence or absence of alien trees in fynbos and encroaching native trees in grassland environments of South Africa have been linked to a wide range of nutrients, soil properties, and soil treatments, including pH, acid saturation, Mg, Ca, Mn, Cu, Zn, B, P, and N-fertilisation (Mills and Allen 2018; Mills et al. 2017). Unpublished data collected from 25 diverse sites across South African Fynbos, Grassland and Savanna sites have shown that soils in sub-sites relatively poor in boron or relatively rich in phosphorus tend to be less wooded than adjacent sub-sites. Boron is of particular interest with regards to tree invasions because the physiological demand for boron per unit photosynthate produced from short, monocotyledonous plants such as grasses is considerably less than for dicotyledonous trees. Indeed, it is the only nutrient that has this distinct difference in demand between grasses and

trees. In the context of the Catabolic Theory, poverty of boron will reduce anabolism, reducing the demand for catabolic nutrients, preventing plants from building up a surplus of photosynthates, and thereby favouring short herbaceous plants over tall woody plants. By contrast, phosphorus is predominantly catabolic as it is needed for producing adenosine triphosphate (the molecule that stores the energy released from the breakdown of carbohydrates and so the ultimate endpoint of catabolism in plants). A deficiency of phosphorus, like deficiencies of copper and zinc, results in accumulation of carbohydrates in plant tissues (Broadley et al. 2012; Graham 1980). Further research is needed to establish whether soil amendments that bind boron or increase phosphorus availability can constrain the establishment of alien tree seedlings.

Tree invasions can also be explained by increases in carbon dioxide levels. As carbon is a limiting anabolic element (as per The Catabolic Theory), increases in carbon in the soil boosts anabolism relative to catabolism, resulting in a surplus of carbohydrates. Thus, greater carbon dioxide levels shift the competitive balance towards carbohydrate-rich plants such as trees.

The impact of edaphic factors on invasions is still, however, an area ripe for more research. There have been a few fairly limited autecological studies [e.g. granite specialists such as Sweet Hakea (*Hakea drupacea*) occur on granite; and the invasive New Zealand Christmas Tree (Metrosideros excelsa) in the Western Cape requires moist organic-rich substrates for germination and establishment, allowing fine-scale habitat suitability to be accurately predicted based on native species with similar edaphic preferences (Rejmánek et al. 2005)]. There is, however, also on-going broader-scale research in the Fynbos Biome. Although fynbos soils are very poor in key nutrients, similarly nutrient-poor soils elsewhere in the world, e.g. Western Australia, support forest vegetation. The paucity of trees in fynbos has been attributed to nutrient and/or water limitations. However, the success of alien trees such as acacias and pines dispels the myth of such resources as a major barrier to tree growth in the fynbos (Richardson and Cowling 1992). Moreover, the interaction between nitrogen-fixing alien Acacia species and the nitrogen-poor soils has resulted in dramatic ecosystem-level impacts and regime shifts (Gaertner et al. 2014; Holmes et al. 2020, Chap. 23). Again, this emphasises the importance of considering bioticabiotic interactions in mediating invasions and their impacts, e.g. the fynbos is highly susceptible to soil-altering invaders. Another result of the fact that many of the landscapes, particularly in the greater Cape Floristic Region, can be characterised as OCBILs i.e. "old, climatically buffered, infertile landscapes" (Hopper 2009), is that the edaphic fauna is composed of many ancient lineages. Such lineages show little biotic resistance to invasion, although this has not been well studied (Janion-Scheepers et al. 2016).

13.4 Climate

South Africa has hot summers, which, combined with aridity, produces significant water stress. Moreover, rainfall seasonality changes dramatically across the country (Fig. 13.1) influencing runoff and evapotranspiration (Schulze and Maharaj 2007b). The majority of the country receives summer rains from the Intertropical Convergence Zone to the east. However, along the west and southwest coast winter rainfall comes from westerly winds over the cold Benguela current (Chase and Meadows 2007; van Wilgen et al. 2020a, Chap. 1). Between these areas, rainfall is intermittent throughout the year. This variation in rainfall seasonality creates distinct phenology among native flora and fauna, and often demarcates the distribution of species (Colville et al. 2014), or maps onto genetic disjunctions within species (Tolley et al. 2014). But such limitations can be alleviated by human-made irrigation schemes or dams [for a discussion of interbasin water transfer (IWT) schemes in South Africa see Box 12.2 in Faulkner et al. (2020), Chap. 12; and Muller (1999)]. Anthropogenic changes in seasonal water availability has resulted in the range expansion of a variety of native species (Okes et al. 2008), and facilitated invasions (Davies et al. 2013; De Villiers et al. 2016; Measey et al. 2020, Chap. 5; Moodley et al. 2014).

The incidence of frost also varies significantly across the country. The low-lying coastal areas tend to be frost-free, but the high-elevation central plateau experiences frost in most years. While frost incidence has severely limited the presence of native trees on the Highveld, many alien trees are frost-hardy and able to invade treeless ecosystems. Moreover, frost damage ("frost heave") in otherwise dense and impenetrable grass swards in the Cathedral Peak area of the Drakensberg has been implicated in creating opportunities for the establishment of Patula Pine (*Pinus patula*) seedlings (Richardson and Bond 1991).

Insect establishment and spread is similarly known to be affected by abiotic conditions. For example, Zimmermann and Moran (1991) argued that rain, hail, and heavy wind (together with predation of eggs by native ants) provided a substantial barrier to the establishment of the biological control agent Cactus Moth (*Cactoblastis cactorum*); and Singh and Olckers (2017) argued that temperature and humidity limited the spread of the biological control agent *Anthonomus santacruzi* that was introduced to control Bugweed (*Solanum mauritianum*).

13.4.1 Species Distribution Models

The marked gradients in temperature, mean annual precipitation, rainfall seasonality, and frost (Fig. 13.1) mean that South Africa is arguably well suited to using species distribution models to predict invasions (Rouget et al. 2004). Species distribution models, which attempt to quantify the environmental niche suitable for a species, have been used to predict the potential distribution of several major plant invaders

Factor	Geographic distribution	Influence on establishment	Influence on spread	Influence on impact
Geomorphology	Geomorphology Low coastal areas, but rising (in some cases sharply) to a large inland plateau. There are several substantial mountain ranges, with two main sys- tems—the Drakensberg, and the Cape Fold Belt.	Elevation itself is unlikely to be a The mountains are substantial barrier to establishment, barriers to natural dispersa though many of the mountain and significant sources of tops are rarely visited so gen- erally subjected to lower col- eral variation. However, a roinsation pressures. poinsation pressures. potential for spread the potential for spread both through mountain systems and up them. Species often spread extensively from	The mountains are substantial barriers to natural dispersal and significant sources of native species biogeographi- cal variation. However, a net- work of paved mountain passes has increased the potential for spread both through mountain systems and up them. Species often spread extensively from mountain toos down	Areas with high levels of relief greatly complicate manage- ment efforts.
Soils	South Africa is generally geolog- ically old with no recent vol- canic activity or glaciation. Consequently, soils tend to be nutrient-poor, but there is a substantial mosaic. Agricul- tural and other activities have profoundly altered soil prop- erties, and the legacy effects of such disturbances on native soil biodiversity and soil chemistry are still poorly understood	The impact of soils on establish- ment success of alien species is likely to be context- dependent. Few alien species are known to be soil special- ists, but such relationships have not been studied in detail.	The movement of soils around the Addition of nutrients country by humans (deliber- (e.g. through legu ately and accidentally) has an sions) can radical important but as yet soils. The resultin unquantified role in the dis- present a major ch cress Little is known about the restoration. role of soils in mediating spread.	Addition of nutrients (e.g. through legume inva- sions) can radically alter soils. The resulting physical changes to the ecosystems present a major challenge to restoration.

Factor	Geographic distribution	Influence on establishment	Influence on spread	Influence on impact
Climate	Mean annual precipitation varies	The seasonal variation in water	Strong (often gale-force) winds	The interaction between climate
	profoundly across the country,	availability limits the estab-	are a feature of many parts of	change and invasions is
	with rainfall seasonality	lishment of some species in	the Fynbos Biome and have	complex, but there are likely
	changing from south-west to	some parts of the country,	likely substantially increased	to be a few general trends:
	north-east.	although urban areas, irriga-	the rates of spread of alien tree	
	Temperatures co-vary along the	tion, and other human modifi-	species (pines and hakeas in	become suitable for tropical
	altitudinal and latitudinal gra-	cations can facilitate spread to	particular).	species; temperate invaders
	dients, with most of	areas otherwise climatically		will increasingly be pushed
	South Africa colder than its	unsuitable.		out; and invasive species will
	northern neighbours.	Low temperatures are a signifi-		reduce the opportunities for
		cant barrier to spread from		native species to shift in
		tropical Africa.		range.
Floods and	All regions of South Africa peri-	Floods create disturbance which	Floods play a major role in the	The relatively small catchments
droughts	odically experience floods and	opens habitat for invasions.	wide-scale distribution of	and often low levels of water
	droughts of varying intensity.	There is an increase in	propagules. Species already	mean that alien species that
	Global climate change is	resources and additional	present can be more widely	alter hydrological features of
	increasing the frequency and	nutrients released in the sys-	distributed, and new species	catchments (in particular
	intensity of these.	tem. Periods of inundation	can be brought into an area.	those that tap into ground
		following floods provide for	During a drought, resistant alien	water) can have profound
		stochastic recruitment events.	species that produce seeds	impacts, worsening the
		Droughts induce high levels of	might be favoured by animal	effects of droughts.
		environmental stress, poten-	dispersers (e.g. birds) over	By changing stream dynamics,
		tially reducing biotic resis-	native species. Indirectly,	and in some cases blocking
		tance. Droughts therefore can	many species are selected for	river flow, invasive plants
		create invasion windows if	drought-resistant traits, and	can also significantly worsen
		alien species can establish	are widely spread for agricul-	the consequences of floods.
		more quickly than native spe-	ture and other uses.	Flood and drought events, espe-
		cies can recover.	Injudicious disaster relief can	cially extreme events, add
			introduce new invasive spe-	complexity to understanding
			cies that undermine the long-	species traits and ecosystem
			term environmental sustain-	properties driving invasions.

Fire	Many of the biomes in South Africa (the Fynbos, Savanna, and Grassland Biomes in particular) are fire- adapted and have evolved to cope with burning (Table 13.2)	Large areas of the country are not suitable for fire-sensitive spe- cies, and so there are a suite of species that, while prominent along road-sides, do not spread into natural ecosystems.	Large areas of the country are notSome species actively disperse asIn the fynbos, invasion of lowsuitable for fire-sensitive spe-a result of fire (e.g. serotinousshrublands by alien trees cicies, and so there are a suite ofpines and hakeas). In addition,increase the intensity of firespecies that, while prominentthe post-fire environment pro-damaging soils and threatealong road-sides, do notvides an opportunity for spe-ing biodiversity, personalspread into naturalcies to invade new areas.property, and human lives.	In the fynbos, invasion of low shrublands by alien trees can increase the intensity of fires, damaging soils and threaten- ing biodiversity, personal property, and human lives.
Land use	Most of the natural environment C (-70%) is used either for livestock production or wild- life ranching, although crop cultivation (dryland and irri- gated) also occurs over a sig- nificant part (\sim 11–13%) of the country. The remaining area is used for a wide range of other G purposes such as nature con- servation, forest plantations, mines, roads, and urban set- tlements. Grazing is country-wide with intensity linked to aridity, and it is higher in communally owned areas.		The availability of water islands has allowed the spread of species through otherwise hostile dry regions, and also allowed for the expansion of several native species includ- ing the Hadeda Ibis (Bostrychia hagedash), and the Painted Reed Frog (Hyperolius marmoratus). Roads and railways act as impor- tant conduits for invasive spread. Livestock can disperse alien spe- cies both as a result of stock movements and by moving around paddocks and encampments.	Invasive species (<i>Prosopis</i> species in particular) have, in some cases, prevented access to grazing areas or rivers, and through direct damage reduced the land available for pastoralism. Grazing can self-select to reduce grazing (i.e. a non-virtuous cycle).

(Higgins et al. 1999; Robertson et al. 2001; Rouget et al. 2004; Trethowan et al. 2011; Walker et al. 2017), and a wide range of other taxa including alien amphibians (Davies et al. 2019), crayfish (Nunes et al. 2017), fish (Lubcker et al. 2014; Zengeya et al. 2013), and fruit flies (De Meyer et al. 2010). Such models have also been used to predict future potential invaders, e.g. to assist in the development of a watch list of species (Faulkner et al. 2014), and to inform surveillance efforts (Faulkner et al. 2017).

Importantly, however, the broad-scale environmental variables typically used as input to species distribution models permit only broad-scale predictions. Humanmediated changes, for instance to water stress (e.g. through irrigation) are difficult to capture in such models. There has been more success in integrating the role of human-caused disturbances by using integrative variables like the "human footprint" ("Global Human Influence Index") metric or other proxies of human influence such as road density or human population density (e.g. Donaldson et al. 2014; Richardson et al. 2005; Thuiller et al. 2006).

To date, most of the distribution modelling has relied on correlative approaches but an increasing use of mechanistic models is likely to both improve the predictions and help identify testable hypotheses that can provide insights for management (Kearney and Porter 2009). Studies have also investigated issues associated with predicting potential distributions, in some cases highlighting important invasion dynamics (Le Maitre et al. 2008; Wilson et al. 2007). For example, the distribution of Port Jackson Willow (*Acacia saligna*) in South Africa does not match its climatic envelope in Western Australia due to introductions originating from an admixed novel genetic entity (Thompson et al. 2011). Understanding sub-specific variation in potential distributions is increasingly recognised as an important consideration in species distributions modelling for invasions (Smith et al. 2019).

13.5 Extreme Climatic Events and Large Infrequent Disturbances

Extreme climatic events (Easterling et al. 2000) and large infrequent disturbances (Turner and Dale 1998) can have profound and long-lasting impacts on the function of ecosystems (Parsons et al. 2006), including on where alien species establish, spread, and invade. Globally, disturbances such as floods and droughts are predicted to increase in severity and frequency due to the effects of global climate change (Lesnikowski et al. 2015). In South Africa, while there is considerable variability in precipitation spatially and temporally (Rouault and Richard 2003), this inter-annual variability has increased over the last ~50 years (Fauchereau et al. 2003). Droughts are likely to become more intense and widespread, and trends show the probability of extreme rainfall increasing (van Wilgen et al. 2020b, Chap. 29). Such changes in climatic conditions are expected to influence invasions (Chown 2010), although the implications and mechanisms are not well understood (Diez et al. 2012).

Major tropical storms or tsunamis are not common in South Africa, nor are there major snowstorms. However, global climate change is expected to lead to a greater frequency of cyclones that affect the east of the country, and these might lead to dramatic increases in the extent of some invasive species. For example, McConnachie et al. (2011) noted that Parthenium Weed (*Parthenium hysterophorus*)"...*reportedly became common and invasive after Cyclone Demoina caused extensive flooding along the east coast of southern Africa in 1984*". Further occurrences such as the March–April 2019 Cyclones Idai and Kenneth, and subsequent flooding events in eastern Mozambique, will probably have similar impacts on the spread of invasive species in this area. In the next sections we discuss how floods and droughts (which are common in the region) have major impacts on a wide range of biological invasions.

13.5.1 Floods

Alien species can often take advantage of flood-induced disturbance, particularly if they tolerate wider environmental conditions (Dukes and Mooney 1999), and/or exhibit traits that facilitate rapid resource acquisition, growth, and colonisation (Pyšek and Richardson 2007). By contrast, large infrequent floods can also act to remove invasions. For example, the flood in the Sabie River in Kruger National Park in 2000 [which had an estimated return interval of 90–200 years depending on the position in the catchment (Smithers et al. 2001)] removed all vegetation and restructured the physical template (Parsons et al. 2006). By 2004 few alien species had re-established—only 19 of 119 herbaceous species and nine of 136 woody species (Foxcroft et al. 2008)—and their abundance was low—6% of all herbaceous species and 3% of all woody species. This state was not stable, however, and a survey of the same sites in 2015 revealed that the number of alien species present had increased (to 40), herbaceous alien species had densified (to 70–80% of the total density), although woody species remained at very low densities (TE Sibiya, unpublished data).

Recruitment of native species in arid regions is frequently linked to rare rainfall events, and it is likely that alien species use the same strategy. Milton and Dean (2010) reported that seedlings of Pink Tamarisk (*Tamarix ramosissima*) occasionally recruited in large numbers following floods in dry riverbeds and dams. *Prosopis* species (Mesquite) in the Karoo appeared to spread substantially following large floods in 1970s and 1980s (Harding and Bate 1991), with a fourfold increase between 1974 and 1991 during above-average rainfall years (Hoffman et al. 1995). Floods disperse Giant Reed (*Arundo donax*) rhizomes, which take advantage and establish in bare disturbed rivers, from where it rapidly invades (Guthrie 2007).

A large amount of research in South Africa has focussed on the impacts of plant invasions on ecosystem services [e.g. on surface water loss (Le Maitre et al. 2000) and on the risk of flood damage (Le Maitre et al. 2014)]. The role that floods play in the invasion process, however, requires further attention. As argued by Richardson

et al. (1997), "Features of the riparian environment that promote invasions include the easier access to moisture (which reduces any drought stresses imposed by prevailing features that delimit the biomes), and periodic disturbances in the form of floods that disperse seeds, prepare them for germination, provide seed beds, and remove competing plants". Invasive woody trees like Weeping Willow (Salix babylonica) and Red Sesbania (Sesbania punicea) can form dense stands, obstruct flow, alter watercourses, and convert well-defined rivers into diffuse systems of shallow streamlets and trickles. An important finding of Galatowitsch and Richardson (2005), working on the Eerste River in the Western Cape, was that "seed regeneration of indigenous trees in these headwater rivers is not disturbance-triggered." This is in contrast to the major invaders of such rivers, for which germination is typically very clearly disturbance-related. With major alterations of the flow regimes in such rivers (Meek et al. 2010), flooding is more common, which provides abundant opportunities for regeneration of the invasive species. These processes, and the impacts caused, can be exacerbated by violent thunder-storms that typify some parts of South Africa (e.g. much of the Grassland Biome).

13.5.2 Droughts

Droughts induce extreme stress conditions that can reduce the biotic resistance of a community over time. If alien species survive longer, and respond quicker once a drought lifts, they will have significant opportunities post-drought (Diez et al. 2012). *Prosopis* species were introduced to South Africa in the late 1880s, and widely distributed as they provide fodder and shade when water is scarce. It is now estimated that invasive *Prosopis* populations cover 1.8 million ha in South Africa (Shackleton et al. 2015). Similarly, the Peruvian Pepper Tree (*Schinus molle*) was selected for its drought tolerance and widely planted along roadsides in arid areas over the past 60 years (Iponga et al. 2008). It out-competes native species and is increasing in abundance (Iponga et al. 2009). Cactaceae species, in particular Mission Prickly Pear (*Opuntia ficus-indica*), were widely planted in some arid regions for a variety of benefits, and have invaded at least 900,000 ha, displacing natural vegetation (Annecke and Moran 1978). Although the importance of drought conditions clearly played a role in their ability to establish, persist, and dominate.

13.6 Fire

A combination of periods of hot, dry weather, flammable vegetation, and abundant sources of ignition means that fires are a regular feature of many (but not all) of the terrestrial landscapes in South Africa (see Table 13.2 for examples; van Wilgen and Scholes 1997). Specifically the Fynbos, Grassland and Savanna Biomes have

Table 13.	Table 13.2 Fire regimes in fire-prone biomes i	in fire-prone biomes in South Africa, with examples of how fires can select for particular plant invasions	w fires can select for particular plant	invasions
Biome	Fire regime	Examples of invasive taxa Whose spread is promoted by fire	That are resistant to fire	That are excluded by fire
Fynbos Grassland	Fynbos Regular fires, typically at intervals between 8 and 15 years, mainly in the dry summer (in the west) or in all months (in the east) (Kraaij and van Wilgen 2014). Fire intensities of up to 21,000 kW m ⁻¹ measured in experimental fires; intensities in wildfires can be considerably higher (van Wilgen et al. 1985). Grassland Regular fires at intervals of 2- 5 years in the dry winter months. Fires are more frequent in areas with higher and more regular rainfall, while at more annual variation in rainfall, and fires are less frequent. Fire intensites have not been quan- tified, but presumably are simi- lar to savana.	Sor	ne Halea and Pinus and other Eucalyptus and Populus trees, and Pittosporum undulatum, Solanum serotinous trees and shrubs; Other taxa with the ability to mauritianum and other species that invade forests and lack adaptive traits to survive fires. Acacia, Paraserianthes and respont after fires. Acacia, Paraserianthes and respont after fires. Paraserianthes and lack adaptive traits to survive fires. Acacia, Paraserianthes and soluter taxa with the ability to fire. Resprout after fires. Paraserianthes and lack adaptive traits to survive fires. of soil-stored seed banks that are stimulated to germinate by fire. Paraserianthes Parathenium hysterophorus, had populat invades can be prevaled to frequent fires. Whether and other large woody plant invaders can be prevalands or Savanna Biomes. Pinus patula and other large prevented from reaching maturity between fires.	Pittosporum undulatum, Solanum mauritianum and other species that invade forests and lack adaptive traits to survive fires. Pinus patula and other large woody plant invaders can be prevented from reaching matu- rity between fires. Cactaceae and other taxa that are pre-adapted to arid climates where fires are absent are also excluded.
				(continued)

		Examples of invasive taxa		
Biome	Biome Fire regime	Whose spread is promoted by fire	That are resistant to fire	That are excluded by fire
Savanna	Savanna Regular fires at intervals of 2–			High-intensity fires can be used to
	5 years in the dry winter			retard invasion by
	months. Fires are more frequent			Chromolaena odorata
	in areas with higher and more			(te Beest et al. 2012).
	regular rainfall, while at more			
	arid sites there is a large inter-			
	annual variation in rainfall, and			
	fires are less frequent (van			
	Wilgen et al. 2004). Fire inten-			
	sities of up to 21,000 kW m^{-1}			
	measured in experimental fires;			
	intensities in wildfires can be			
	considerably higher (Govender			
	et al. 2006).			

Table 13.2 (continued)

evolved with fire; fires are either absent or very infrequent due to a lack of fuel in the Nama Karoo, Succulent Karoo, Desert Biomes, and arid parts of the Savanna Biome; and in the Forest and Albany Thicket Biomes fires are largely excluded due to the non-flammable vegetation (van Wilgen et al. 1990).

Fires can either promote or retard invasions, depending on the ability of individual species to respond to fires. There are four broad types of responses of plants to fire.

1. Serotiny

Serotiny has evolved specifically as a mechanism for plant populations to persist in regions characterised by frequent fires (Lamont et al. 1991). Several major invasive plant species in South Africa (e.g. *Hakea* and *Pinus* species) accumulate seed banks in serotinous cones or follicles over several flowering seasons. These plants are typically killed by fires and spread over considerable distances by means of winged seeds that germinate in the post-fire environment. Spread and densification is therefore facilitated by fires which occur at intervals that allow the plants to mature and accumulate large seed banks during inter-fire periods (Richardson et al. 1987). Without such fires, invasions are either very slow or do not happen (e.g., Geerts et al. 2013b).

2. Soil-Stored Seed Banks

Trees and shrubs in the genera *Acacia* and *Paraserianthes* have soil-stored seed banks whose germination is stimulated by fire (Richardson and Kluge 2008). The hard-coated seeds are shed each year and accumulate in the soil. The heat from fires stimulates mass germination, so that stands of these invasive plants become denser after each fire.

3. Resprouting

Species pre-adapted to survive fires by means of re-sprouting do so either from underground rootstocks or from epicormic buds at the base of the stem or below the bark in the canopy (e.g. *Eucalyptus* and *Populus* species, and some alien perennial grass species). In cases where species resprout vigorously after a fire, the lack of competition in the post fire environment can mean that regular fires enhance invasion [e.g. Kudzu Vine (*Pueraria montana*) (Geerts et al. 2016)].

4. Fire Sensitive Species

Alien plant species native to areas where fires do not occur are unlikely to possess mechanisms to persist in fire-prone areas. Examples include plant species that invade forests [Sweet Pittosporum (*Pittosporum undulatum*), *Bugweed (Solanum mauritianum*)] or very arid areas that seldom experience fire (Cactaceae). An intolerance to natural fire regimes has been cited as a main reason why some alien plants are limited to disturbed road-sides and do not invade natural ecosystems (Geerts et al. 2013a; Holmes et al. 2018). Native forest trees that are embedded in fire-prone fynbos vegetation are fire-sensitive, but native forest patches are able to persist because of differences in their fuel properties that exclude fires (van Wilgen et al. 1990). The seeds of native forest trees can germinate on recently-burnt fynbos

sites, but do not establish or persist, as they require enhanced nutrients and moisture, as well as long fire-free intervals (Manders and Richardson 1992).

5. The Influence of Fire Regimes

The effect of fires on invasions also depends on fire frequency. Invasive alien trees and shrubs, such as Pinus and Hakea species, invade the treeless fynbos because they are pre-adapted to fire-prone ecosystems, and can establish and reach reproductive maturity between fires. The frequency and intensity of fires in Africa has also been postulated as the main reason why African grasses are widespread invaders elsewhere in the world, but alien grasses are relatively unsuccessful in Africa (Visser et al. 2016). Higher-rainfall Grassland and Savanna Biomes can burn every second year, killing most serotinous species before they reach reproductive age, thus preventing invasions [Table 13.2, though cf. species such as Pompom Weed (Campuloclinium macrocephalum) and American Bramble (Rubus cuneifolius) that are tolerant of frequent fires and thus able to invade]. Fynbos, on the other hand, usually burns at intervals of 10 years or more (Kraaij and van Wilgen 2014) which allows serotinous plants to mature and invade. The short fire cycles explain why Pinus patula is not as aggressively invasive in the Grassland Biome (despite widespread plantations) as other Pinus species in the Fynbos. Importantly, however, invasive species can also alter fire frequencies to their advantage, e.g. frequent fires can prevent resprouting or reseeding species such as Australian wattles (Acacia species), but once such invasive species become dominant, they shade out grasses, remove the primary fuel for fires, and alter fire frequency in a way that gives them a competitive advantage (Gaertner et al. 2014).

Of course, fire does not act alone in promoting invasions, and there are strong interactions between herbivory, fire, and invasion. Over-grazing removes fuel before the vegetation can burn, leading to the removal of fire from the dynamics of the ecosystem and allowing some invasive plants to colonise areas disturbed by over-grazing (O'Connor and van Wilgen 2020, Chap. 13). In the Fynbos, the interaction between fire and wind has been crucial in shaping the invasion window for alien trees and shrubs such as hakeas and pines (Richardson and Brown 1986).

13.7 Interactions Between Land Use and Other Drivers

Land use reflects the socioeconomic function of land (Martinez and Mollicone 2012) and refers to the multitude of ways in which people utilise, manipulate, manage, or unintentionally modify the environment, usually to obtain a product that can be consumed, traded or sold. Abiotic factors, such as climate, geomorphology and soils, play a key role in determining the nature and intensity of land use as well as the influence that land use has on invasives. In South Africa, most of the environment (~70%) is used either for livestock production or wildlife ranching (Meissner et al. 2013) although crop cultivation (dryland and irrigated) also occurs over a significant part (~11–13%) of the country (Schoeman et al. 2013). The remaining area is used

for a wide range of other purposes such as nature conservation, forest plantations, mines, roads, and urban settlements (Fairbanks et al. 2000).

The impact of land use on invasions is context-dependent and changes across spatial and temporal scales depending on regional climatic, habitat, and local disturbance factors (Cabra-Rivas et al. 2016; Gonzalez-Moreno et al. 2014; Walker et al. 2017). At large spatial scales environmental factors, especially climate, seem most important (Terzano et al. 2018), while at landscape or habitat scales, local landuse practices also influence the establishment and spread of alien species (Thuiller et al. 2006). Examining plant invasions in South Africa, Rouget and Richardson (2003) found that there is a stronger response to environmental factors at large spatial scales. Exploring this in more detail for invasive tree species that are also commercially important crops in South Africa, Rouget et al. (2002) found that the distribution of invasive stands was largely explained by climatic factors, even when key factors that are known to drive invasions at the landscape scale, such as propagule pressure from plantations and landuse, were included in models. In a study at the landscape scale, Rouget et al. (2001) found soil pH to be the most important variable for explaining invasive pine distribution in a highly fragmented semi-arid shrubland. Similarly, Goodall et al. (2011) showed that the presence of the herbaceous Pompom Weed in the grasslands of Gauteng Province is affected by environmental factors such as rainfall, topography, and soil texture at large spatial scales. However, at a more local level, historical contingencies, and specific land use practices, were more important in determining where plants are found. In their study, degraded rangelands, fallow fields, and drained wetlands exhibited a greater dominance of Pompom Weed than did rangelands that were covered by a healthy grass sward. Well-managed rangelands in relatively good condition, therefore, were better able to resist invasion by Pompom Weed than overgrazed, frequently-burned rangelands in poor condition.

In rangelands, herbivory on both native and alien species affects the abundance and rate of spread of invasive species. Steinschen et al. (1996) found that heavy grazing in Namaqualand's rangelands promoted the spread of annual alien grasses such as Japanese Brome (*Bromus pectinatus*). Continuous, heavy grazing removes the competitive dominance of perennial shrubs, which, in turn, promotes the spread of annual grasses, with concomitant negative impacts for sheep production in the affected region. However, local environmental conditions also influence specific outcomes and biotic interactions are mediated in complex ways by abiotic factors such as climate and soil. For example, a field experiment in the arid savanna of the Northern Cape involving the manipulation of seedlings of the naturalised Peruvian Peppertree (*Schinus molle*) showed that browsing reduced the establishment, growth and survival of seedlings (Iponga et al. 2009). The precise outcome was strongly influenced by soil type (greater success in fertile versus low nutrient status soils) and microsite (greater survival under large native tree canopies than in the open).

The land use type (e.g. livestock production, arable lands) and the intensity of land use do not always affect the establishment and rate of spread of invasive species in intuitive ways. For example, Schor et al. (2015) showed how disturbance influences the spread of the invasive Bugweed in KwaZulu-Natal. They suggest that

intense land use (e.g. overgrazing) leads to reduced frugivore abundance, which, in turn, means that fewer fruit of the invasive Bugweed are eaten and dispersed by animals and, by inference, reduced rates of spread. However, increased land use intensity can also lead to an increase in the abundance of particular alien species such as Australian Pest Pear (*Opuntia stricta* var. *stricta*) (Strum et al. 2015).

In protected areas the number of settlements and cultivated fields as well as the intensity of grazing are generally far lower. Opportunities for long-distance dispersal via road corridors are also significantly curtailed since the road network is less extensive and used less. The boundaries of protected areas can, therefore, provide an effective filter to the spread of invasive species which generally decline in abundance inside the reserve. In their study of the Kruger National Park, for example, Foxcroft et al. (2011) concluded that the park boundary provided an effective barrier to invasions since the records of invasive plant species declined rapidly beyond 1.5 km inside the park.

Proximity to highly-disturbed environments has an important influence on the cover and richness of alien plants. In general, urban areas act both as points of introduction and as bridge-heads for alien species (Gaertner et al. 2017; Potgieter et al. 2020, Chap. 11). This is evident both at regional scales and at landscape scales (Donaldson et al. 2014; Milton et al. 2007). Small towns in particular contain a high diversity of alien plants and opportunities for spread into neighbouring natural ecosystems (McLean et al. 2017, 2018). Roads and railways can also both facilitate the spread of alien plants in South Africa and, by providing disturbance, provide sites for establishment [cf. Faulkner et al. (2020, Chap. 12); though see also Kalwij et al. (2008)]. For example, the distribution of the invasive Fountain Grass (Pennisetum setaceum) closely tracks the road-network and associated disturbances (Rahlao et al. 2010), while Schinus molle was often planted as a road-side shade tree, creating foci for invasions (Richardson et al. 2010). Other human modifications of the environment, e.g. fencing and the construction of telegraph poles, will presumably have had a similar range of impacts on invasions and their spread. The development of highly disturbed agricultural fields poses a particular problem for the spread of invasive aliens (van Rensburg et al. 2018), which is perhaps greatest for riparian zones. Meek et al. (2010) surveyed the vegetation of a river corridor passing through different types of land use in the fynbos. They showed that alien plants were significantly more abundant at sites adjacent to agricultural fields and urban areas as compared with natural areas or grazing lands.

Perhaps the best example of how land use disturbance facilitates the spread of invasive species is the role that plantation forestry has played in the expansion of alien conifers in South Africa. Van Wilgen and Richardson (2012) estimated that the extent of invasive conifer stands, mostly pines, is more than four times greater than the extent of formal forestry plantations (0.66 vs. 2.9 million ha), but that formal plantations continue to provide propagules for invasive conifers to expand their range into natural environments across South Africa.

The type and intensity of land use and how it has been practised over time are, therefore, useful predictors of the distribution of alien species. For management purposes, the influence of particular land use practices on the abundance and rate of spread of invasive species provides practical insights. These include insights into how alien species are introduced [e.g. as ornamentals introduced in small numbers to multiple foci (towns) or as forestry species introduced in large numbers to a few locations (Donaldson et al. 2014)]; and insights into how they are spread around [e.g. through road maintenance equipment (Geerts et al. 2016; Kaplan et al. 2014)]. Understanding such mechanisms can be used to prioritise surveillance and control measures (Wilson et al. 2017). However, despite there being widespread recognition that the human footprint is a key determinant of the success of alien species (Thuiller et al. 2006), very few details of how land use affects alien species distributions in South Africa are known.

13.8 Conclusion

Various hypotheses in invasion science are related primarily to environmental factors—habitat filtering; environmental heterogeneity; increased resource acquisition; disturbance; dynamic equilibrium model; opportunity window; and resourceenemy release (Catford et al. 2009; Jeschke and Heger 2018). Many of these hypotheses are underpinned by the notion that abiotic factors can both promote and limit invasions, and that there is a "sweet-spot". For example, Buckley et al. (2007) argued that at an intermediate level of disturbance there is a "weed-shaped hole" when there is sufficient disruption of native communities to create opportunities for alien plant species without conditions being so adverse as to prevent establishment at all.

In light of this, it is not surprising that the probability of invasions in South Africa is profoundly influenced by environmental factors in often complex ways. In general, climate is most influential at a broad-scale; microsite conditions at a local scale; and the influence of humans operates across scales by determining where alien species are introduced and where they can establish and spread. Nonetheless, most invasions are context-specific. In consequence: (1) rules of thumb often do not have the discriminatory power needed to reliably inform management and policy; and so (2) there is still much to be gained from autecological studies [e.g. see Richardson et al. (2000) for a discussion of the interacting factors that determine the distribution of *Prosopis* spp. invasions in South Africa]. Will it inevitably always be this way? Possibly, but it certainly seems that the interaction between invasions and environmental factors is likely to become more complicated as it plays out in the context of other global change drivers.

Acknowledgements We acknowledge support from the DSI-NRF Centre of Excellence for Invasion Biology. DMR acknowledges support from the National Research Foundation (grant 85417). SG acknowledges support from the CPUT University Research Fund. The South African Department of Environment, Forestry, and Fisheries (DEFF) are thanked for funding the South African National Biodiversity Institute noting that this publication does not necessarily represent the views or opinions of DEFF or its employees.

References

- Allanson BR, Baird D (1999) Estuaries of South Africa. Cambridge University Press, Cambridge Annecke DP, Moran VC (1978) Critical reviews of biological pest-control in South Africa.
- 2. Prickly pear, Opuntia ficus indica (L) Miller. J Entomol Soc South Afr 41:161-188
- Broadley M, Brown P, Cakmak I, Rengel Z, Zhao FJ (2012) Function of nutrients: micronutrients. Marschner's mineral nutrition of higher plants, 3rd edn. Elsevier Academic, San Diego. https:// doi.org/10.1016/b978-0-12-384905-2.00007-8
- Buckley YM, Bolker BM, Rees M (2007) Disturbance, invasion and re-invasion: managing the weed-shaped hole in disturbed ecosystems Ecol Lett 10:809–817. https://doi.org/10.1111/j. 1461-0248.2007.01067.x. ISSN: 1461-023X
- Cabra-Rivas I, Saldana A, Castro-Diez P, Gallien L (2016) A multi-scale approach to identify invasion drivers and invaders' future dynamics. Biol Invasions 18:411–426. https://doi.org/10. 1007/s10530-015-1015-z
- Catford JA, Jansson R, Nilsson C (2009) Reducing redundancy in invasion ecology by integrating hypotheses into a single theoretical framework. Divers Distrib 15:22–40. https://doi.org/10. 1111/j.1472-4642.2008.00521.x
- Chase BM, Meadows ME (2007) Late Quaternary dynamics of southern Africa's winter rainfall zone. Earth-Sci Rev 84:103–138. https://doi.org/10.1016/j.earscirev.2007.06.002
- Chown SL (2010) Temporal biodiversity change in transformed landscapes: a southern African perspective. Philos Trans R Soc B-Biol Sci 365:3729–3742. https://doi.org/10.1098/rstb.2010. 0274
- Colville JF et al (2014) Floristic and faunal Cape biochoria: do they exist? In: Allsopp N, Colville JF, Verboom GA (eds) Fynbos: ecology, evolution, and conservation of a megadiverse region. Oxford University Press, Oxford, pp 73–92
- Cramer MD, West AG, Power SC, Skelton R, Stock WD (2014) Plant ecophysiological diversity. In: Allsopp N, Colville JF, Verboom GA (eds) Fynbos: ecology, evolution, and conservation of a megadiverse region. Oxford University Press, Oxford, pp 248–272
- Davies SJ, Clusella-Trullas S, Hui C, McGeoch MA (2013) Farm dams facilitate amphibian invasion: extra-limital range expansion of the painted reed frog in South Africa. Austral Ecol 38:851–863. https://doi.org/10.1111/aec.12022
- Davies SJ, Hill MP, McGeoch MA, Clusella-Trullas S (2019) Niche shift and resource supplementation facilitate an amphibian range expansion. Divers Distrib 25:154–165. https://doi.org/10. 1111/ddi.12841
- De Meyer M et al (2010) Ecological niche and potential geographic distribution of the invasive fruit fly *Bactrocera invadens* (Diptera, Tephritidae). Bull Entomol Res 100:35–48. https://doi.org/10. 1017/s0007485309006713
- De Villiers M et al (2016) The potential distribution of *Bactrocera dorsalis*: considering phenology and irrigation patterns. Bull Entomol Res 106:19–33. https://doi.org/10.1017/ s0007485315000693
- Department of Environmental Affairs (2015) South African National Land Cover Dataset (2013/ 2014). GEOTERRAIMAGE. Department of Environmental Affairs, South Africa. Available from https://egis.environment.gov.za/data_egis/data_download/current (version 05, February 2015)
- Department of Water and Sanitation (2016) National Water Act (36/1998): New nine (9) Water Management Areas of South Africa vol 40279. Government Gazette of South Africa, Pretoria
- Diez JM et al (2012) Will extreme climatic events facilitate biological invasions? Front Ecol Evol 10:249–257. https://doi.org/10.1890/110137
- Donaldson JE et al (2014) Invasion trajectory of alien trees: the role of introduction pathway and planting history. Glob Change Biol 20:1527–1537. https://doi.org/10.1111/gcb.12486
- Dukes JS, Mooney HA (1999) Does global change increase the success of biological invaders? Trends Ecol Evol 14:135–139. https://doi.org/10.1016/s0169-5347(98)01554-7

- Easterling DR et al (2000) Climate extremes: observations, modeling, and impacts. Science 289:2068–2074. https://doi.org/10.1126/science.289.5487.2068
- Fairbanks DHK et al (2000) The South African land-cover characteristics database: a synopsis of the landscape. S Afr J Sci 96:69–82
- Fauchereau N, Trzaska S, Rouault M, Richard Y (2003) Rainfall variability and changes in Southern Africa during the 20th century in the global warming context. Nat Hazards 29:139–154. https://doi.org/10.1023/a:1023630924100
- Faulkner KT, Robertson MP, Rouget M, Wilson JRU (2014) A simple, rapid methodology for developing invasive species watch lists. Biol Conserv 179:25–32. https://doi.org/10.1016/j. biocon.2014.08.014
- Faulkner KT, Robertson MP, Rouget M, Wilson JRU (2017) Prioritising surveillance for alien organisms transported as stowaways on ships travelling to South Africa. PLoS One 12: e0173340. https://doi.org/10.1371/journal.pone.0173340
- Faulkner KT et al (2020) South Africa's pathways of introduction and dispersal and how they have changed over time. In: van Wilgen BW, Measey J, Richardson DM, Wilson JR, Zengeya TA (eds) Biological invasions in South Africa. Springer, Berlin, pp 311–352. https://doi.org/10. 1007/978-3-030-32394-3_12
- Forsyth GG, Kruger F, Le Maitre D (2010) National veldfire risk assessment: analysis of exposure of social, economic and environmental assets to veldfire hazards in South Africa. CSIR Natural Resources and the Environment. CSIR Report No: CSIR/NRE/ECO/ER/2010/0023/C. Available from http://bgis.sanbi.org/Projects/Detail/176, Stellenbosch
- Foxcroft LC, Parsons M, McLoughlin CA, Richardson DM (2008) Patterns of alien plant distribution in a river landscape following an extreme flood. S Afr J Bot 74:463–475. https://doi.org/10. 1016/j.sajb.2008.01.181
- Foxcroft LC, Jarosik V, Pysek P, Richardson DM, Rouget M (2011) Protected-area boundaries as filters of plant invasions. Conserv Biol 25:400–405. https://doi.org/10.1111/j.1523-1739.2010. 01617.x
- Gaertner M et al (2014) Invasive plants as drivers of regime shifts: identifying high-priority invaders that alter feedback relationships. Divers Distrib 20:733–744. https://doi.org/10.1111/ ddi.12182
- Gaertner M et al (2017) Non-native species in urban envrionments: patterns, processes, impacts and challenges. Biol Invasions 19:3461–3470. https://doi.org/10.1007/s10530-017-1598-7
- Galatowitsch S, Richardson DM (2005) Riparian scrub recovery after clearing of invasive alien trees in headwater streams of the Western Cape, South Africa. Biol Conserv 122:509–521. https://doi.org/10.1016/j.biocon.2004.09.008
- Geerts S, Botha PW, Visser V, Richardson DM, Wilson JRU (2013a) Montpellier broom (*Genista monspessulana*) and Spanish broom (*Spartium junceum*) in South Africa: an assessment of invasiveness and options for management. S Afr J Bot 87:134–145. https://doi.org/10.1016/j. sajb.2013.03.019
- Geerts S et al (2013b) The absence of fire can cause a lag phase—the invasion dynamics of *Banksia* ericifolia (Proteaceae). Austral Ecol 38:931–941. https://doi.org/10.1111/aec.12035
- Geerts S, Mashele BV, Visser V, Wilson JRU (2016) Lack of human-assisted dispersal means *Pueraria montana* var. *lobata* (kudzu vine) could still be eradicated from South Africa. Biol Invasions 18:3119–3126. https://doi.org/10.1007/s10530-016-1226-y
- Gonzalez-Moreno P, Diez JM, Ibanez I, Font X, Vila M (2014) Plant invasions are contextdependent: multiscale effects of climate, human activity and habitat. Divers Distrib 20:720–731. https://doi.org/10.1111/ddi.12206
- Goodall J, Witkowski ETF, Morris CD, Henderson L (2011) Are environmental factors important facilitators of Pompom Weed (*Campuloclinium macrocephalum*) invasion in South African rangelands? Biol Invasions 13:2217–2231. https://doi.org/10.1007/s10530-011-0035-6
- Govender N, Trollope WSW, van Wilgen BW (2006) The effect of fire season, fire frequency, rainfall and management on fire intensities in savanna vegetation in South Africa. J Appl Ecol 43:748–758

- Graham RD (1980) The distribution of copper and soluble carbohydrates in wheat plants grown at high and low-levels of copper supply. Z Pflanzenernahrung Bodenkunde 143:161–169. https:// doi.org/10.1002/jpln.19801430205
- Greve M, von der Meden CEO, Janion-Scheepers C (2020) Biological invasions in South Africa's offshore sub-Antarctic territories. In: van Wilgen BW, Measey J, Richardson DM, Wilson JR, Zengeya TA (eds) Biological invasions in South Africa. Springer, Berlin, pp 205–226. https://doi.org/10.1007/978-3-030-32394-3_8
- Guthrie G (2007) Impacts of the invasive reed *Arundo donax* on biodiversity at the communityecosystem level. University of the Western Cape, Cape Town
- Harding GB, Bate GC (1991) The occurrence of invasive *Prosopis* species in the north-western Cape, South Africa. S Afr J Sci 87:188–192
- Hartmann J, Moosdorf N (2012) The new global lithological map database GLiM: a representation of rock properties at the Earth surface. Geochem Geophys Geosyst 13:Q12004. https://doi.org/ 10.1029/2012gc004370
- Higgins SI, Richardson DM, Cowling RM, Trinder-Smith TH (1999) Predicting the landscapescale distribution of alien plants and their threat to plant diversity. Conserv Biol 13:303–313. https://doi.org/10.1046/j.1523-1739.1999.013002303.x
- Hoffman MT, Sonnenberg D, Hurford JL, Jagger BW (1995) The ecology and management of Riemvasmaak's natural resources. National Botanical Institute, Claremont
- Holmes PM, Rebelo AG, Irlich UM (2018) Invasive potential and management of naturalised ornamentals across an urban environmental gradient with a focus on *Centranthus ruber*. Bothalia 48:a2345. https://doi.org/10.4102/abc.v48i1.2345
- Holmes PM et al (2020) Biological invasions and ecological restoration in South Africa. In: van Wilgen BW, Measey J, Richardson DM, Wilson JR, Zengeya TA (eds) Biological invasions in South Africa. Springer, Berlin, pp 661–696. https://doi.org/10.1007/978-3-030-32394-3_23
- Hopper SD (2009) OCBIL theory: towards an integrated understanding of the evolution, ecology and conservation of biodiversity on old, climatically buffered, infertile landscapes. Plant Soil 322:49–86. https://doi.org/10.1007/s11104-009-0068-0
- Iponga DM, Milton SJ, Richardson DM (2008) Superiority in competition for light: a crucial attribute defining the impact of the invasive alien tree *Schinus molle* (Anacardiaceae) in South African savanna. J Arid Environ 72:612–623. https://doi.org/10.1016/j.jaridenv.2007. 10.001
- Iponga DM, Milton SJ, Richardson DM (2009) Soil type, microsite, and herbivory influence growth and survival of *Schinus molle* (Peruvian pepper tree) invading semi-arid African savanna. Biol Invasions 11:159–169. https://doi.org/10.1007/s10530-008-9221-6
- Janion-Scheepers C, Griffiths CL (2020) Alien terrestrial invertebrates in South Africa. In: van Wilgen BW, Measey J, Richardson DM, Wilson JR, Zengeya TA (eds) Biological invasions in South Africa. Springer, Berlin, pp 183–204. https://doi.org/10.1007/978-3-030-32394-3_7
- Janion-Scheepers C et al (2016) Soil biota in a megadiverse country: current knowledge and future research directions in South Africa. Pedobiologia 59:129–174. https://doi.org/10.1016/j.pedobi. 2016.03.004
- Jeschke J, Heger T (eds) (2018) Invasion Biology: Hypotheses and Evidence. CABI invasives series. CABI, Wallingford
- Kalwij JM, Milton SJ, McGeoch MA (2008) Road verges as invasion corridors? A spatial hierarchical test in an arid ecosystem. Landsc Ecol 23:439–451. https://doi.org/10.1007/ s10980-008-9201-3
- Kalwij JM, Robertson MP, van Rensburg BJ (2015) Annual monitoring reveals rapid upward movement of exotic plants in a montane ecosystem. Biol Invasions 17:3517–3529. https://doi. org/10.1007/s10530-015-0975-3
- Kaplan H, van Niekerk A, Le Roux JJ, Richardson DM, Wilson JRU (2014) Incorporating risk mapping at multiple spatial scales into eradication management plans. Biol Invasions 16:691–703. https://doi.org/10.1007/s10530-013-0611-z

- Kearney M, Porter W (2009) Mechanistic niche modelling: combining physiological and spatial data to predict species' ranges. Ecol Lett 12:334–350. https://doi.org/10.1111/j.1461-0248. 2008.01277.x
- Kraaij T, van Wilgen BW (2014) Drivers, ecology, and management of fire in fynbos. In: Allsopp N, Colville JF, Verboom GA (eds) Fynbos: ecology, evolution, and conservation of a megadiverse region. Oxford University Press, Oxford, pp 48–72
- Lamont BB, Le Maitre DC, Cowling RM, Enright NJ (1991) Canopy seed storage in woody-plants. Bot Rev 57:277–317. https://doi.org/10.1007/bf02858770
- Le Maitre DC, Versfeld DB, Chapman RA (2000) The impact of invading alien plants on surface water reources in South Africa: a preliminary assessment. Water SA 26:397–408
- Le Maitre DC, Thuiller W, Schonegevel L (2008) Developing an approach to defining the potential distributions of invasive plant species: a case study of Hakea species in South Africa. Glob Ecol Biogeogr 17:569–584. https://doi.org/10.1111/j.1466-8238.2008.00407.x
- Le Maitre DC, Kotzee IM, O'Farrell PJ (2014) Impacts of land-cover change on the water flow regulation ecosystem service: invasive alien plants, fire and their policy implications. Land Use Policy 36:171–181. https://doi.org/10.1016/j.landusepol.2013.07.007
- Lesnikowski AC, Ford JD, Berrang-Ford L, Barrera M, Heymann J (2015) How are we adapting to climate change? A global assessment. Mitig Adapt Strateg Glob Chang 20:277–293. https://doi.org/10.1007/s11027-013-9491-x
- Lubcker N, Zengeya TA, Dabrowski J, Robertson MP (2014) Predicting the potential distribution of invasive silver carp *Hypophthalmichthys molitrix* in South Africa. Afr J Aquat Sci 39:157–165. https://doi.org/10.2989/16085914.2014.926856
- Manders PT, Richardson DM (1992) Colonization of Cape fynbos communities by forest components. For Ecol Manag 48:277–293
- Martinez S, Mollicone D (2012) From land cover to land use: a methodology to assess land use from remote sensing data. Remote Sens 4:1024–1045. https://doi.org/10.3390/rs4041024
- McConnachie AJ et al (2011) Current and potential geographical distribution of the invasive plant *Parthenium hysterophorus* (Asteraceae) in eastern and southern Africa. Weed Res 51:71–84. https://doi.org/10.1111/j.1365-3180.2010.00820.x
- McLean P, Gallien L, Wilson JRU, Gaertner M, Richardson DM (2017) Small urban centres as launching sites for plant invasions in natural areas: insights from South Africa. Biol Invasions 19:3541–3556. https://doi.org/10.1007/s10530-017-1600-4
- McLean P, Wilson JRU, Gaertner M, Kritzinger-Klopper S, Richardson DM (2018) The distribution and status of alien plants in a small South African town. S Afr J Bot 117:71–78. https://doi. org/10.1016/j.sajb.2018.02.392
- Measey J, Hui C, Somers M (2020) Terrestrial vertebrate invasions in South Africa. In: van Wilgen BW, Measey J, Richardson DM, Wilson JR, Zengeya TA (eds) Biological invasions in South Africa. Springer, Berlin, pp 113–150. https://doi.org/10.1007/978-3-030-32394-3_5
- Meek CS, Richardson DM, Mucina L (2010) A river runs through it: land-use and the composition of vegetation along a riparian corridor in the Cape Floristic Region, South Africa. Biol Conserv 143:156–164. https://doi.org/10.1016/j.biocon.2009.09.021
- Meissner HH, Scholtz MM, Palmer AR (2013) Sustainability of the South African Livestock Sector towards 2050 Part 1: worth and impact of the sector. S Afr J Anim Sci 43:282–297. https://doi. org/10.4314/sajas.v43i3.5
- Milewski AV, Mills AJ (2010) Does life consistently maximise energy intensity? Biol Rev 85:859–879. https://doi.org/10.1111/j.1469-185X.2010.00131.x
- Milewski AV, Mills AJ (2015) Why was the Highveld treeless? Looking laterally to the Pampas for global edaphic principles beyond biogeographical accidents. S Afr J Bot 101:98–106. https:// doi.org/10.1016/j.sajb.2015.05.019
- Mills AJ, Allen JL (2018) Searching for David within the Goliath of alien woody plant invasions in the Western Cape Province. S Afr J Sci 114(8–10). https://doi.org/10.17159/sajs.2018/a0285
- Mills AJ et al (2013a) Constraint on woody cover in relation to nutrient content of soils in western southern Africa. Oikos 122:136–148. https://doi.org/10.1111/j.1600-0706.2012.20417.x

- Mills AJ, Milewski AV, Rogers KH, Witkowski ETF, Stalmans M (2013b) Boundary of treeless grassland in relation to nutrient content of soils on the Highveld of South Africa. Geoderma 200:165–171. https://doi.org/10.1016/j.geoderma.2013.02.007
- Mills AJ, Milewski AV, Sirami C (2016) A preliminary test of catabolic nutrients in explanation of the puzzling treelessness of grassland in mesic Australia. Austral Ecol 41:927–937. https://doi. org/10.1111/aec.12385
- Mills AJ, Milewski AV, Snyman D, Jordaan JJ (2017) Effects of anabolic and catabolic nutrients on woody plant encroachment after long-term experimental fertilization in a South African savanna. PLoS One 12. https://doi.org/10.1371/journal.pone.0179848
- Milton SJ (2004) Grasses as invasive alien plants in South Africa. S Afr J Sci 100:69-75
- Milton SJ, Dean WRJ (2010) Plant invasions in arid areas: special problems and solutions: a South African perspective. Biol Invasions 12:3935–3948. https://doi.org/10.1007/s10530-010-9820-x
- Milton SJ et al (2007) Invasive alien plants infiltrate bird-mediated shrub nucleation processes in arid savanna. J Ecol 95:648–661
- Moodley D, Geerts S, Rebelo T, Richardson DM, Wilson JRU (2014) Site-specific conditions influence plant naturalization: the case of alien Proteaceae in South Africa. Acta Oecol 59:62–71. https://doi.org/10.1016/j.actao.2014.05.005
- Mucina L, Rutherford MC (eds) (2006) The vegetation of South Africa, Lesotho and Swaziland. South African National Biodiversity Institute, Pretoria
- Muller M (1999) Interbasin water sharing: a South African perspective. In: Proceedings of the international workshop on interbasin water transfer, 25–27 April 1999. UNESCO, Paris, pp 61–70
- Nunes AL, Zengeya TA, Measey J, Weyl OLF (2017) Freshwater crayfish invasions in South Africa: past, present and potential future. Afr J Aquat Sci 42:309–323. https://doi.org/ 10.2989/16085914.2017.1405788
- O'Connor T, van Wilgen BW (2020) The impact of invasive alien plants on rangelands in South Africa. In: van Wilgen BW, Measey J, Richardson DM, Wilson JR, Zengeya TA (eds) Biological invasions in South Africa. Springer, Berlin, pp 457–486. https://doi.org/10.1007/ 978-3-030-32394-3_16
- Okes NC, Hockey PAR, Cumming GS (2008) Habitat use and life history as predictors of bird responses to habitat change. Conserv Biol 22:151–162. https://doi.org/10.1111/j.1523-1739. 2007.00862.x
- Parsons M, McLoughlin CA, Rountree MW, Rogers KH (2006) The biotic and abiotic legacy of a large infrequent flood disturbance in the Sabie River, South Africa. River Res Appl 22:187–201. https://doi.org/10.1002/rra.905
- Potgieter LJ et al (2020) Biological invasions in South Africa's urban ecosystems: patterns, processes, impacts and management. In: van Wilgen BW, Measey J, Richardson DM, Wilson JR, Zengeya TA (eds) Biological invasions in South Africa. Springer, Berlin, pp 273–310. https://doi.org/10.1007/978-3-030-32394-3_11
- Pyšek P, Richardson DM (2007) Traits associated with invasiveness in alien plants: where do we stand? In: Nentwig W (ed) Biological invasions. Springer, Berlin, pp 97–125
- Rahlao SJ, Milton SJ, Esler KJ, Barnard P (2010) The distribution of invasive *Pennisetum setaceum* along roadsides in western South Africa: the role of corridor interchanges. Weed Res 50:537–543. https://doi.org/10.1111/j.1365-3180.2010.00801.x
- Rejmánek M, Richardson DM, Pyšek P (2005) Plant invasions and invasibility of plant communities. In: van der Maarel E (ed) Vegetation ecology. Blackwell, Malden, pp 332–355
- Richardson DM, Bond WJ (1991) Determinants of plant distribution: evidence from pine invasions. Am Nat 137:639–668. https://doi.org/10.1086/285186
- Richardson DM, Brown PJ (1986) Invasion of mesic mountain fynbos by *Pinus radiata*. S Afr J Bot 52:529–536
- Richardson DM, Cowling RM (1992) Why is mountain fynbos invasible and which species invade?
 In: van Wilgen BW, Richardson DM, Kruger FJ, van Hensbergen HJ (eds) Fire in South African mountain fynbos. Ecological studies 93. Springer, Berlin, pp 161–181

- Richardson DM, Kluge RL (2008) Seed banks of invasive Australian Acacia species in South Africa: role in invasiveness and options for management. Perspect Plant Ecol Evol Syst 10:161–177. https://doi.org/10.1016/j.ppees.2008.03.001
- Richardson DM, Thuiller W (2007) Home away from home—objective mapping of high-risk source areas for plant introductions Divers Distrib 13:299–312. https://doi.org/10.1111/j. 1472-4642.2007.00337.x. ISSN: 1366-9516
- Richardson DM, van Wilgen BW, Mitchell DT (1987) Aspects of the reproductive ecology of 4 -Australian Hakea species (Proteaceae) in South Africa. Oecologia 71:345–354. https://doi.org/ 10.1007/bf00378706
- Richardson DM, Macdonald IAW, Hoffmann JH, Henderson L (1997) Alien plant invasions. In: Cowling RM, Richardson DM, Pierce SM (eds) Vegetation of southern Africa. Cambridge University Press, Cambridge, pp 535–570
- Richardson DM et al (2000) Invasive alien species and global change: a South African perspective. In: Mooney HA, Hobbs RJ (eds) Invasive species in a changing world. Island Press, Washington, DC, pp 303–349
- Richardson DM et al (2005) Species richness of alien plants in South Africa: environmental correlates and the relationship with indigenous plant species richness. Ecoscience 12:391–402
- Richardson DM et al (2010) Accommodating scenarios of climate change and management in modelling the distribution of the invasive tree *Schinus molle* in South Africa. Ecography 33:1049–1061. https://doi.org/10.1111/j.1600-0587.2010.06350.x
- Robertson MP, Caithness N, Villet MH (2001) A PCA based modelling technique for predicting environmental suitability for organisms from presence records. Divers Distrib 7:15–27
- Robinson TB, Peters K, Brooker B (2020) Coastal invasions: the South African context. In: van Wilgen BW, Measey J, Richardson DM, Wilson JR, Zengeya TA (eds) Biological invasions in South Africa. Springer, Berlin, pp 227–246. https://doi.org/10.1007/978-3-030-32394-3_9
- Rouault M, Richard Y (2003) Intensity and spatial extension of drought in South Africa at different time scales. Water SA 29:489–500
- Rouget M, Richardson DM (2003) Understanding patterns of plant invasion at different spatial scales: quantifying the roles of environment and propagule pressure. In: Child LE et al (eds) Plant invasions: ecological threats and management solutions. Backhuys, Leiden, pp 3–15
- Rouget M, Richardson DM, Milton SJ, Polakow D (2001) Predicting invasion dynamics of four alien *Pinus* species in a highly fragmented semi-arid shrubland in South Africa. Plant Ecol 152:79–92. https://doi.org/10.1023/a:1011412427075
- Rouget M, Richardson DM, Nel JA, van Wilgen BW (2002) Commercially-important trees as invasive aliens towards spatially explicit risk assessment at a national scale. Biol Invasions 4:397–412
- Rouget M et al (2004) Mapping the potential ranges of major plant invaders in South Africa, Lesotho and Swaziland using climatic suitability. Divers Distrib 10:475–484
- Schoeman F, Newby TS, Thompson MW, van den Berg EC (2013) South African national landcover change map. S Afr J Geomatics 2:94–105
- Schor J, Farwig N, Berens DG (2015) Intensive land-use and high native fruit availability reduce fruit removal of the invasive Solanum mauritianum in South Africa. S Afr J Bot 96:6–12. https:// doi.org/10.1016/j.sajb.2014.11.004
- Schulze RE, Lynch SD (2007) Annual precipitation. In: Schulze RE (ed) South African Atlas of climatology and agrohydrology. Water Research Commission, WRC Report 1489/1/06, Section 1.1. Available from the South African Risk and Vulnerability Atlas. Online Spatial Database 2.0. http://sarva2.dirisa.org/resources/documents, Pretoria
- Schulze RE, Maharaj M (2007a) Mean annual temperature. In: Schulze RE (ed) South African Atlas of climatology and agrohydrology. Water Research Commission, WRC Report 1489/1/06, Section 1.1. Available from the South African Risk and Vulnerability Atlas. Online Spatial Database 2.0. http://sarva2.dirisa.org/resources/documents, Pretoria
- Schulze RE, Maharaj M (2007b) Rainfall seasonality. In: Schulze RE (ed) South African Atlas of climatology and agrohydrology. Water Research Commission, WRC Report 1489/1/06,

Section 1.1. Available from the South African Risk and Vulnerability Atlas. Online Spatial Database 2.0. http://sarva2.dirisa.org/resources/documents, Pretoria

- Shackleton RT, Le Maitre DC, van Wilgen BW, Richardson DM (2015) The impact of invasive alien Prosopis species (mesquite) on native plants in different environments in South Africa. S Afr J Bot 97:25–31. https://doi.org/10.1016/j.sajb.2014.12.008
- Singh D, Olckers T (2017) Climate constrains the establishment and proliferation of Anthonomus santacruzi, a flower-feeding biological control agent of the invasive weed Solanum mauritianum in South Africa. Biocontrol Sci Tech 27:475–484. https://doi.org/10.1080/ 09583157.2017.1303663
- Smith AB, Godsoe W, Rodriguez-Sanchez F, Wang HH, Warren D (2019) Niche estimation above and below the species level. Trends Ecol Evol 34:260–273. https://doi.org/10.1016/j.tree.2018. 10.012
- Smithers JC, Schulze RE, Pike A, Jewitt GPW (2001) A hydrological perspective of the February 2000 floods: a case study in the Sabie River Catchment. Water SA 27:325–332
- Steinschen AK, Gorne A, Milton SJ (1996) Threats to the Namaqualand flowers: outcompeted by grass or exterminated by grazing? S Afr J Sci 92:237–242
- Strum SC, Stirling G, Mutunga SK (2015) The perfect storm: land use change promotes Opuntia stricta's invasion of pastoral rangelands in Kenya. J Arid Environ 118:37–47. https://doi.org/10. 1016/j.jaridenv.2015.02.015
- te Beest M, Cromsigt J, Ngobese J, Olff H (2012) Managing invasions at the cost of native habitat? An experimental test of the impact of fire on the invasion of *Chromolaena odorata* in a South African savanna. Biol Invasions 14:607–618. https://doi.org/10.1007/s10530-011-0102-z
- Terzano D et al (2018) Environmental and anthropogenic determinants of the spread of alien plant species: insights from South Africa's quaternary catchments. Plant Ecol 219:277–297. https://doi.org/10.1007/s11258-018-0795-5
- Thompson GD et al (2011) Predicting the subspecific identity of invasive species using distribution models: *Acacia saligna* as an example. Divers Distrib 17:1001–1014
- Thuiller W, Richardson DM, Rouget M, Procheş Ş, Wilson JRU (2006) Interactions between environment, species traits and human uses describe patterns of plant invasion. Ecology 87:1755–1769
- Tolley KA, Bowie RCK, Measey GJ, Price BW, Forest F (2014) The shifting landscape of genes since the Pliocene: terrestrial phylogeography in the Greater Cape Floristic Region. In: Allsopp N, Colville JF, Verboom GA (eds) Fynbos: ecology, evolution, and conservation of a megadiverse region. Oxford University Press, Oxford, pp 142–163
- Trethowan PD, Robertson MP, McConnachie AJ (2011) Ecological niche modelling of an invasive alien plant and its potential biological control agents. S Afr J Bot 77:137–146. https://doi.org/10. 1016/j.sajb.2010.07.007
- Turner MG, Dale VH (1998) Comparing large, infrequent disturbances: what have we learned? Ecosystems 1:493–496. https://doi.org/10.1007/s100219900045
- USGS (2014) Shuttle Radar Topography Mission, 1 Arc-Second Global, Global Land Cover Facility. University of Maryland, College Park, Maryland. http://dwtkns.com/srtm30m. Accessed 1 Dec 2017
- van Rensburg J, van Wilgen BW, Richardson DM (2018) Reconstructing the spread of invasive alien plants on privately-owned land in the Cape Floristic Region: Vergelegen Wine Estate as a case study. S Afr Geogr J 100:180–195. https://doi.org/10.1080/03736245.2017.1340187
- van Wilgen BW, Richardson DM (2012) Three centuries of managing introduced conifers in South Africa: benefits, impacts, changing perceptions and conflict resolution. J Environ Manag 106:56–68
- van Wilgen BW, Scholes RJ (1997) The vegetation and fire regimes of southern hemisphere Africa. In: van Wilgen BW, Andreae MO, Goldammer GJ, Lindesay JA (eds) Fire in southern African savannas: ecological and atmospheric perspectives. Wits University Press, Johannesburg, pp 27–46
- van Wilgen BW, Le Maitre DC, Kruger FJ (1985) Fire behaviour in South African fynbos (macchia) vegetation and predictions from Rothermel's fire model. J Appl Ecol 22:207–216

- van Wilgen BW, Higgins KB, Bellstedt DU (1990) The role of vegetation structure and fuel chemistry in excluding fire from forest patches in the fire-prone fynbos shrublands of South Africa. J Ecol 78:210–222. https://doi.org/10.2307/2261046
- van Wilgen BW, Govender N, Biggs HC, Ntsala D, Funda XN (2004) Response of Savanna fire regimes to changing fire-management policies in a large African National Park. Conserv Biol 18:1533–1540. https://doi.org/10.1111/j.1523-1739.2004.00362.x
- van Wilgen BW, Measey J, Richardson DM, Wilson JR, Zengeya T (2020a) Biological invasions in South Africa: an overview. In: van Wilgen BW, Measey J, Richardson DM, Wilson JR, Zengeya TA (eds) Biological invasions in South Africa. Springer, Berlin, pp 3–30. https://doi. org/10.1007/978-3-030-32394-3_1
- van Wilgen NJ, van Wilgen BW, Midgley GF (2020b) Biological invasions as a component of South Africa's global change research effort. In: van Wilgen BW, Measey J, Richardson DM, Wilson JR, Zengeya TA (eds) Biological invasions in South Africa. Springer, Berlin, pp 851– 874. https://doi.org/10.1007/978-3-030-32394-3_29
- Visser V et al (2016) Much more give than take: South Africa as a major donor but infrequent recipient of invasive non-native grasses. Glob Ecol Biogeogr 25:679–692. https://doi.org/10. 1111/geb.12445
- Walker GA, Robertson MP, Gaertner M, Gallien L, Richardson DM (2017) The potential range of *Ailanthus altissima* (tree of heaven) in South Africa: the roles of climate, land use and disturbance. Biol Invasions 19:3675–3690. https://doi.org/10.1007/s10530-017-1597-8
- Weyl OLF et al (2020) Alien freshwater fauna in South Africa. In: van Wilgen BW, Measey J, Richardson DM, Wilson JR, Zengeya TA (eds) Biological invasions in South Africa. Springer, Berlin, pp 151–182. https://doi.org/10.1007/978-3-030-32394-3_6
- Wilson JRU et al (2007) Residence time and potential range: crucial considerations in modelling plant invasions. Divers Distrib 13:11–22
- Wilson JR, Panetta FD, Lindgren C (2017) Detecting and responding to alien plant incursions. Ecology, biodiversity, and conservation. Cambridge University Press, Cambridge
- Zengeya TA, Robertson MP, Booth AJ, Chimimba CT (2013) Ecological niche modeling of the invasive potential of Nile tilapia *Oreochromis niloticus* in African river systems: concerns and implications for the conservation of indigenous congenerics. Biol Invasions 15:1507–1521. https://doi.org/10.1007/s10530-012-0386-7
- Zimmermann HG, Moran VC (1991) Biological control of prickly pear, *Opuntia ficus-indica* (Cactaceae), in South Africa. Agric Ecosyst Environ 37:29–35. https://doi.org/10.1016/0167-8809(91)90137-m

Open Access This chapter is licensed under the terms of the Creative Commons Attribution 4.0 International License (http://creativecommons.org/licenses/by/4.0/), which permits use, sharing, adaptation, distribution and reproduction in any medium or format, as long as you give appropriate credit to the original author(s) and the source, provide a link to the Creative Commons licence and indicate if changes were made.

The images or other third party material in this chapter are included in the chapter's Creative Commons licence, unless indicated otherwise in a credit line to the material. If material is not included in the chapter's Creative Commons licence and your intended use is not permitted by statutory regulation or exceeds the permitted use, you will need to obtain permission directly from the copyright holder.

